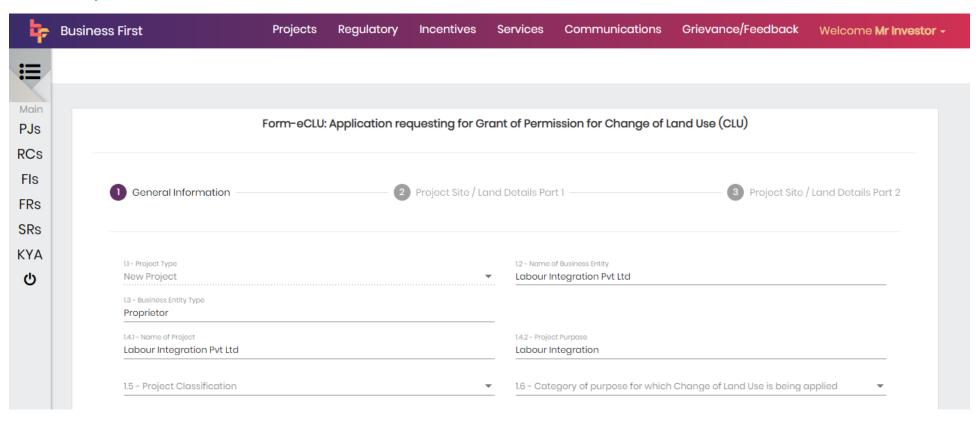
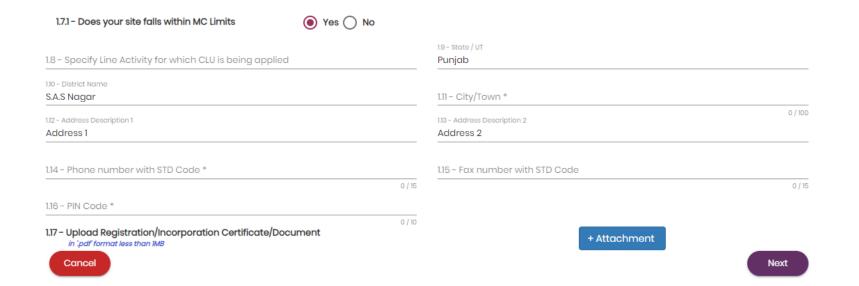
Grant of Permission for Change of Land Use from Department of Local Government

Application Form Layout:







Main PJs

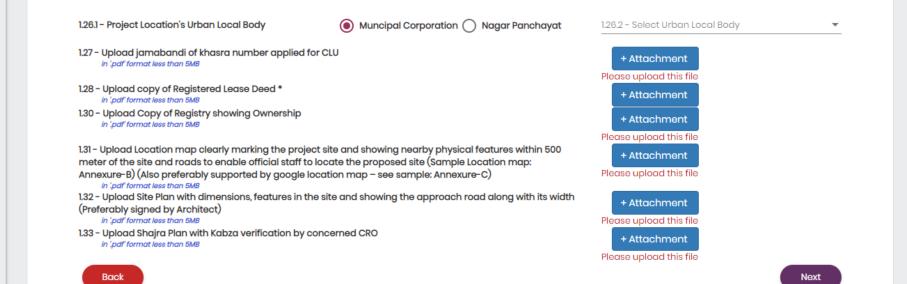
RCs FIs

FRs

SRs

KYA ტ

General Information		2 Project Site / Land Details Part 1		Project Site / Land Details Part 2	
.18 - Scale of Measurement (As	specified by Patwari on	Aks-Shajra Plan) ▼			
1.19 - Select District		<u>*</u> 1	▼ 1.20 - Select Tehsil ▼		•
1.21 - Village/Town/City Name			1.22 - Pin Code		
		,	1.24 - Musteol & Khasra Nos O		
.23 - Hadbast No. *					
25 - List of Khasra number for v	ter Khasra numbers unde	0/5	0	Biswasi/Sarsai	
0 . 25 - List of Khasra number for v (In case of Mustarka, Please ent	which CLU is being applie ter Khasra numbers unde Bigha	od for er kabja only and upload kabja ta	0	Biswasi/Sarsai O	Biswasi
0 .25 - List of Khasra number for v (In case of Mustarka, Please ent Bigha/Kanal	ter Khasra numbers unde	od for er kabja only and upload kabja to Biswa/Marla	asdeek report)		Biswasi







PJs **RCs**

FIs FRs

SRs

KYA ψ

Form-eCLU: Application requesting for Grant of Permission for Change of Land Use (CLU) Project Site / Land Details Part 1 3 Project Site / Land Details Part 2 General Information 1.35 - Whether the land free from any encumbrance Yes No 1.36 - Upload Detail Project Report, mentioning the purpose & detail of the project + Attachment in '.pdf' format less than 15MB Please upload this file 1.37 - Status of Site / Land 1.38 - Land Zone as per Master Plan (optional) 1.39 - Width of existing approach revenue road/rasta (In feet) 0 / 100 1.40 - Whether approach to site [Entry/ Exit] from National Highway, Attach Provisional NOC/Clearance of Yes No National Highway Authority of India, MoRTH 1.41 - Whether approach to site [Entry/Exit] from Scheduled Road (List of Scheduled Roads), Attach NOC from Yes No Not Applicable PWD (B&R) Punjab 1.42 - If the site is in vicinity of railway line, whether provision to atleast 100 feet open space from railway line Yes No Not Applicable 1.43 - Whether the site is abutting on any canal, river or Drain, then whether NOC of Department of Irrigation Yes No Not Applicable obtained 1.44 - Whether any electrical line passes through project site (optional) Yes No Yes No 1.45 - Whether any court case on the land 1.46 - Whether the case has been rejected by any other authority Yes No 1.47 - Remarks, if any

1.48 - Declaration

I Labour Integration on behaft of Labour Integration Pvt Ltd, do hereby undertake as under that:

1. All the facts, figures and information submitted are true and correct and nothing has been misstated or misrepresented or concealed therein.

2. All the documents submitted/uploaded are genuine and authentic.

3. The site/land for which Change of Land Use is being applied is .

4. All applicable statutory laws, rules, regulations and notifications shall be binding.

5, In the event of any false /incorrect / fake / misleading submission of any facts/ figures/ information/documents submitted or concealment of these thereupon at any point of time, then, the applicant and the business entity shall be liable for prosecution and / or penalization.

6. Any further responses, replies, information, additional fees/charges required/sought from time to time, while processing this application, shall be submitted appropriately in a time-bound manner as and when demanded.

7. Any instruction passed on while processing this application shall be binding.

8. It is understood that merely submission of this application do not guarantee acceptance/approval for the request applied for.

■ I Agree and Accept Terms & Conditions

Date: 26/11/2018

Labour Integration Address 1 Address 2 SAS Nagar (Mohali),S.A.S Nagar Punjab,India

Fee Details

Sr.No.	Description	Amount (₹)
1	Processing Fee	6000
	Total	Amount (₹):6000/-

Back

Save as Draft

Proceed for Payment



Documents to be Submitted:

- 1. Upload jamabandi of khasra number applied for CLU
- 2. Upload list of khasra numbers applied for CLU
- 3. Upload copy of Registered Lease Deed
- 4. Upload Copy of Registry showing Ownership
- 5. Upload Copy of Development Agreement
- 6. Upload Copy of Circle Revenue Officer Report
- 7. Upload Location map clearly marking the project site and showing nearby physical features within 500 meter of the site and roads to enable official staff to locate the proposed site (Sample Location map: Annexure-B) (Also preferably supported by google location map see sample: Annexure-C)
- 8. Upload Site Plan with dimensions, features in the site and showing the approach road along with its width (Preferably signed by Architect)
- 9. Upload Shajra Plan with Kabza verification by concerned CRO